Strafford County, NH County and State

## **Additional Documentation**

Submit the following items with the completed form:

• Maps: A USGS map (7.5 or 15 minute series) indicating the property's location.

A **Sketch map** for historic districts and properties having large acreage or numerous resources. Key all photographs to this map.

- Continuation Sheets
- Additional items: (Check with the SHPO or FPO for any additional items.)

## Photographs:

Submit clear and descriptive photographs. The size of each image must be 1600x1200 pixels at 300 ppi (pixels per inch) or larger. Key all photographs to the sketch map.

Name of Property: Wiswall Falls Mill Site

City or Vicinity: Durham

County: Strafford

State: New Hampshire

Photographer: Nichole Gillis

Date Photographed: 5/20/2011 and 7/12/2011

## Description of Photograph(s) and number:

- Photograph 1. Structure 1 Power Canal, view south.
- Photograph 2. Rip-rap breakwater at Power Canal outlet, view southwest.
- Photograph 3. Structure 2 Sawmill Foundation, west/center wall, view southeast.
- Photograph 4. Structure 2 Sawmill Foundation, south wall, view north.
- Photograph 5. Reconstructed fish ladder with corner of the Sawmill Foundation preserved in place, view east.
- Photograph 6. Possible former exterior foundation/raceway wall of Structure 2 Sawmill Foundation, view northeast.
- Photograph 7. Structure 3- Paper Mill Foundation, southeast corner, view northeast.

Photograph 8. Structures 1 and 3, southwest corner of Power Canal and north wall of Paper Mill Foundation, view northwest.

- Photograph 9. Brick and stone machine pad, Structure 3 Paper Mill, view west.
- Photograph 10. Structure 4 Boiler Room, southwest brick foundation wall, view northeast.
- Photograph 11. Structure 5 Office Building, north and west foundation walls, view southwest.

Photograph 12. Structure 6 - Bridge Retaining Wall, view southeast.

Photograph 13. Structure 6 – Bridge Abutments and Retaining Wall, view east.

Photograph 14. Structure 8 - Stockhouse, southwest corner, view northeast.


Photograph 15. Structure 10 – Grist/Flour Mill Foundation, west foundation wall downstream (south) of Sawmill Foundation.

Photograph 16. Structure 11 – 1868 Crib Dam Remains, view east.


Photograph 17. Structure 12 – Possible Well, view south.




Photograph 1. Structure 1 – Power Canal, view south.



Photograph 2. Rip-rap breakwater at Power Canal outlet, view southwest.




Photograph 3. Structure 2 – Sawmill Foundation, west/center wall, view southeast.




Photograph 4. Structure 2 – Sawmill Foundation, south wall, view north.



Photograph 5. Reconstructed fish ladder with corner of the Sawmill Foundation preserved in place, view east.



Photograph 6. Possible former exterior foundation/raceway wall of Structure 2 - Sawmill Foundation, view northeast.



Photograph 7. Structure 3- Paper Mill Foundation, southeast corner, view northeast.




Photograph 8. Structures 1 and 3, southwest corner of Power Canal and north wall of Paper Mill Foundation, view northwest.



Photograph 9. Brick and stone machine pad, Structure 3 – Paper Mill, view west.



Photograph 10. Structure 4 – Boiler Room, southwest brick foundation wall, view northeast.



Photograph 11. Structure 5 – Office Building, north and west foundation walls, view southwest.



Photograph 12. Structure 6 – Bridge Retaining Wall, view southeast.



Photograph 13. Structure 6 – Bridge Abutments and Retaining Wall, view east.



Photograph 14. Structure 8 – Stockhouse, southwest corner, view northeast.



Photograph 15. Structure 10 – Grist/Flour Mill Foundation, west foundation wall downstream (south) of Sawmill Foundation.



Photograph 16. Structure 11 – 1868 Crib Dam Remains, view east.



Photograph 17. Structure 12 – Possible Well, view south.

Property Owner:	
(Complete this item at the request of the SHPO or FPO.)	
name Town of Durham	
street & number 15 Newmarket Road	telephone (603) 868-5571
city or town Durham	state NH zip code 03824

**Paperwork Reduction Act Statement:** This information is being collected for applications to the National Register of Historic Places to nominate properties for listing or determine eligibility for listing, to list properties, and to amend existing listings. Response to this request is required to obtain a benefit in accordance with the National Historic Preservation Act, as amended (16 U.S.C.460 et seq.).

benefit in accordance with the National Historic Preservation Act, as amended (16 U.S.C.460 et seq.). Estimated Burden Statement: Public reporting burden for this form is estimated to average 18 hours per response including time for reviewing instructions, gathering and maintaining data, and completing and reviewing the form. Direct comments regarding this burden estimate or any aspect of this form to the Office of Planning and Performance Management. U.S. Dept. of the Interior, 1849 C. Street, NW, Washington, DC.