








- |  |   |
|--|---|
|  Father Lawless Fields--Woodridge Park |  Conservation Land |
|  Spruce Hole Conservation Area         |  UNH Lands         |
|  Oyster River Forest                   |  Roads             |
|  |  Streams           |

## LOCUS MAP

Father Lawless Fields  
Woodridge Park

Durham, NH



Map by  
Ibis Wildlife Consulting  
December 18, 2014

0 0.25 0.5 Mile



Boundaries and features are approximate. Conservation lands and UNH lands, roads, town lines, streams, and background (1-ft 2010-2011 aerial imagery) from NH GRANIT. Father Lawless Fields--Woodridge Park boundary from Durham tax parcel data.